

RESEARCH PAPER

OPEN ACCESS

Floristic composition, life forms and geographical distribution of semi steppe pastures of Western Zagros (case study: Perdanan, West Azerbaijan, Iran)

S. Ghollasimood¹, O. Amousi², B. Fattahi³

'Department of Watershed and Range Management, Faculty of Natural Resources and Environment, University of Birjand, Birjand, Iran

²Graduated Master of Science student in Range Management, Department of Watershed and Range Management, Faculty of Natural Resources and Environment, University of Birjand, Birjand, Iran ³Department of Watershed and Range Management, Faculty of Environment & Natural Resources, University of Malayer, Malayer, Iran

Article published on April 02, 2014

Key words: Floristic composition, geographical distribution, life form, West Azerbaijan.

Abstract

Western forests in Iran cover more than 5 million hectares which compromised 45% of total forest of Iran. Floristic composition of this forest is poorly described while they are under sever threat of degradation. Species compositions were studied through 797 ha of Perdanan pastures in 30 km far from Piranshahr. The average rainfall is 670 mm per year, the altitude is 1455 m and the climate is semi-arid and cold. In total 108 species belong to 29 family within 84 genes were identified. The most spacious family were Poaceae (16 species, 18.39%) followed by Asteraceae (15 species, 13.9%), Fabaceae (14 species, 12.96%) and Apiaceae (8 species, 7.4%). Therophytes were the dominant life forms, accounted for 33.3%, followed by hemicryptophytes (28%), phanerophytes (21.3%), chamaeophytes (10.2%) and cryptophytes (6.4%). Irano-Turanian was the most dominant 34.5% (30 species) chorotypes and 28.17% (25 species) belong to Irano-Turanian-Mediterranean-Euro-Siberian in which showed this area not only located in Irano-Turanian but is on the belt between these two areas.

*Corresponding Author: S. Ghollasimood 🖂 sgholasimod@birjand.ac.ir

Introduction

Conservation of biodiversity in forests is a vital issue and a major challenge because of its key role in human welfare (Hopper, 2004; Stephens and Wagner, 2007). However, rising pressures on biodiversity are resulting from local and regional development pathways and direct extractive resource use (Scholes and Biggs, 2004) and changes in species composition will, in turn, have important consequences for ecosystem-level (Elley et al., 2011; Swaine and Liebsch, 2011; Wright, 2005; Bradshaw et al., 2008 and Peres et al., 2010). Zagros Mountains is from south-west to northwest of Iran and the altitude is 4000 m (Noroozi et al., 2007). These mountains receive humidity from Mediterranean and act as barrier to clouds. This area with more than 5500 years old is home to an appreciable portion of Iran biodiversity and some of its ecosystems retain relatively intact species. Oak trees (Quercus infectia) and Pistacia atlantica (Ebrahimi et al., 2003; Ghazanfari et al., 2004; El-Moslimany, 1986) commonly dominate forests of the Zagros Mountains (Pourreza et al., 2008). After northern forest (Hyrcanian forest), this is the most important and valuable forest include evergreen or droughtdeciduous fine-leaved and broad-leaved forms. However its destruction is still continuing at high rates (Ghazanfari et al., 2004), this process, especially threatens Iran biodiversity because this area consider as one of hotspots regarding many endemic vascular plant species.

It is now increasingly appreciated that anthropogenic climate changes whose impacts are predicted to be most prominent in mountains, population increase which puts a yet higher pressure on natural resources in order to agriculture, grazing and fire are likely to progressively cause changes on this area and its biodiversity and that these will generally be negative from both ecological and economic perspectives (IPCC, 2007). Pourreza *et al.*, (2008) investigated on *Pistacia atlantica* as a valuable species in Zagros. Results showed trees exceeding 50 cm were rare in most areas and in some areas trees are harvested by

J. Bio. & Env. Sci. 2014

the time they reach 30 cm. It may require more than 200 years for trees to reach 1 m diameter. In recent years, a lack of smaller size classes has been observed in Qalajeh forest, which is located in the Zagros Mountain region of western Iran. Gazanfari et al., (2004) established a series of plots in an area typical of Qalajeh forest to characterize the diameter distribution of the wild pistachio component. They confirmed a deficit of stems <30 cm dbh. Pourreza et al., (2012) revealed the spatial pattern of tree species in Zagros area. They showed the pattern was aggregated and it implied the unsuccessful establishment of regeneration, missing trees with DBH<16 cm and the quality of seedbed resulted in the existing of this spatial structure. In addition, an experiment was conducted by Arzani et al., (2006) to compare forage quality of 22 native species belong to 11 families of Zagros Mountain. The results indicated adequate nutrients were available in vegetation communities including the evaluated species. According to Ghazanfari et al., (2004) and Pourhashemi et al., (2004) Most areas of Zagros forests have been over utilized and degraded, owing to a wide variety of factors. Management practices vary locally and have been found to be unsustainable (Ghazanfari et al., 2004) in many locations. Noroozi et al., (2007) prepared biogeographical patterns of the alpine flora of Iran and they found 682 species belong to 193 genera and 39 families. The alpine zone is commonly characterized by many species of hemicryptophytes and thorny cushions.

A number of species were already listed and mapped in the Western foothills of Zagros by Norrozi *et al.*, (2007). This study aimed at describing the main vegetation types in the poorly known area of Perdanan, in terms of species composition and growth form distribution. Despite the ecological uniqueness on the one hand and the extensive destruction on the other, the study of this forest vegetation has been neglected and it is necessary to describe more precisely the different existing vegetation types for future monitoring and conservational purposes.

Methods and materials

Study area

This study was performed in Perdanan pastures (Figure 1) 30 km far from Piranshahr (Western Azerbaijan) between 45° 8' E altitude and 36° 42' N longitude and comprised 797 ha. The climate is typically semi-arid and cold, mean annual temperature is 12 °c and the elevation is 1455 m above the sea level. The summer is arid, hot and sunny with intensive radiation most of the time. Both annual and diurnal amplitudes of temperature can be very high, on the soil surface in particular. Water supply during the arid summer is derived mainly from melting snow. The time of snowmelt is the most characteristic factor which determines vegetation patterns and the distribution of plant communities in these mountains. The mean humidity is 51% and the texture is deep soil with alkaline pH.

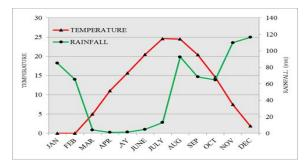


Fig. 1. Emberothermic curve of study area.

Plot censuses

All plant species were recorded and enumerated in 2012 and 2013. The time of sampling always corresponded with the peak of vegetation season, which lasts from April to July. 200 plots (100 m² each) were sampled to cover the physiognomically different vegetation types across the area. Species identification took place at the herbarium of Faculty of Agriculture by means of taxonomic keys and reference books (Akhani, 2005; Assadi *et al.*, 1988-2010) flora. Plant phenotypes were determined according to the Raunkiaer's life form specifications (Asri, 2000).

Resuls

A total of 108 species (non-tree), 84 genus belong to 29 families were encountered within 797 ha (Table 1). The most spacious rich families were Poaceae (16 species, 18.4%), followed by Asteraceae (15 species, 13.9%) and Fabaceae (14 species, 12.96%) (Figures. 2 and 3). Figure 4 shows the percentage of species according to life-form. Therophytes with 33.3% (36 species) showed the highest life-form followed by hemicryptophytes 28% (30 species), phanerophytes 21.3% (23 species), chamaephytes 10.2% (11 species), cryptophytes 6.4% (7 species). Geographical distribution of species revealed more than 34% of species (30 species) belong to Irano-Turanian and 28.7% (25 species) were found in Irano-Turanian, Euro-Siberian and Mediteranean (Figure 5). As many as 20 families (38%) were represented by only one species, 9.5% by two species and 52% by more than two species. Families with high numbers of species are Poaceae and Asteraceae. The ratio of monocots to dicots in the area is 21 to 87 species.

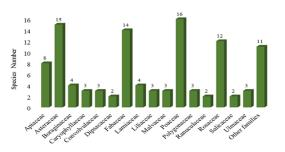


Fig. 2. Frequency graph of plants families in the study area.

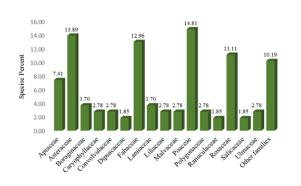


Fig. 3. Percent graph of plants families in the study area.

77 | Sharifnia *et al*

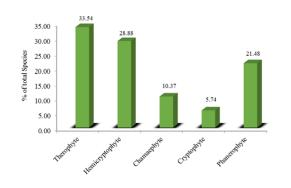


Fig. 4. Life form spectrum of plants in the study area.

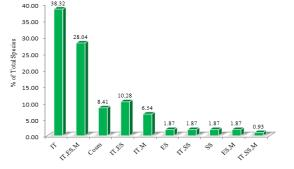


Fig. 5. Chorological types spectrum in the study area.

Table 1. List of family, species, life form and chorotypes in the study area. chorotypes (IT, Irano-Turanian; ES, European-Siberian; M, Mediterranean; Cosm, Cosmopolite; SS, Sahara-Sindian), Life forms (Th, Therophyte; He, Hemicryptophyte; Ch, Chamaephyte; Ge, Geophte; Cr, Cryptophyte; Ph, Phanerophyte).

FAMILY	SPECIES	Chorotypes	Life forms	Endemic
Anacardiaceae	Pistacia mutica Desf	IT,ES	Ph	
Apiaceae	Caucalis platycarpos L.	IT,ES	Th	*
	Chaerophyllum aureum L.	IT,ES	Не	*
	<i>Torilis arvensis</i> (Huds.) Link	IT,ES,M	Th	
	<i>Eryngium billardieri</i> F. delaroche	IT	Не	
	Actinolema macrolema Boiss	IT	Ch	
	Eryngium thyrsoideum Boiss.	IT	Ch	
	Falcaria vulgaris Brenh.	IT,ES,M	He	
	Chaerophyllum	IT,ES,M	Ch	
	macrospermum (Spreng.) Fisch et C.			
	A. Mey.			
Aristolochiacea	Aristolochia olivieri Collegno.	IT,ES,M	Не	
e				
Asteraceae	Achillea millefolium L.	IT	Не	
	Anthemis sp.	IT	Th	
	Centaurea albonitens Turrill	IT,ES	Th	
	Centaurea sp.	IT,ES	Th	
	Centaurea solstitialis L. subsp.	IT,M	Th	
	Solstitialis			
	Centaurea sp.	IT	Th	
	Centaurea virgata Lam. subsp.	IT	Th	
	squarrosa (Willd.) Gugler			
	Gundelia tournefortii L.	IT	Не	
	Taraxacum bessarabicum	IT,ES	Ph	
	(Hornem.) HandMzt.			

J. Bio. & Env. Sci. 2014

	Cirsium alatum (S.G. Gmelin)	IT	Ch	
	Bobrov			
	Cirsium haussknechtii Boiss.	ES,M	Ch	
	Echinops ritrodes Bunge.	IT	Не	
	<i>Echinops macrophyllus</i> Boiss. & Hausskn.	IT	Не	*
	Scorzonera sp.	IT	Не	
Astercaeae	Onopordon leptolepis DC.	IT	Не	
Biebersteiniace ae	Bieberstinia multifida DC.	IT,ES,M	Ch	
Boraginaceae	Anchusa barrellieri (All.) Vitman	IT,ES,M	Th	
	Anchusa sp.	IT,ES,M	Th	
	Anchusa azurea Mill.	IT,ES,M	Th	
Brassicaceae	Cardaria draba (L.) Desv.	Cosm	Не	
Caryophyllaceae	Silen latifolia poir.	IT,ES	He	
	Cerastium sp.	Cosm	Th	
	<i>Dianthus orientalis</i> subsp. Gorganicus Rech.F.	IT	Ch	
Cannaceae	Cannabis sativa L.	IT,ES	Ch	
Convolvulaceae	Convolvulus arvensis L.	Cosm	He	
	Convolvolus sp.	Cosm	Th	
	Cuscuta campestris Yunck.	SS	Th	
Cyperaceae	Carex hirta L.	IT	Не	
Dipsacaceae	Cephalaria sp.	IT	Th	
	Scabisa olivieri Coult.	IT,SS	Th	
Fabaceae	Astragalus (Cystium) kurdaicus Saposhn. ex Summ.	IT,ES	Не	
	Astragalus pinetorum Boiss.	IT	Не	
	Astragalus remotijugus Boiss.	IT	Не	
	Astragalus tragacantha ssp. vicentinus	IT	Не	
	Glycyrrhiza glabra L.	IT,ES,M	Не	*
	Medicago sativa L.	Cosm	Th	*
	Melilotus sp.	IT,ES,M	Th	
	Robinia pseudoacacia L.	IT,ES,M	Ph	
	Trifolium pratense L.	IT,ES,M	Не	
	Trifolium prosumbens L.	IT,ES,M	Th	

	Trifolium purpureum Loisel.	IT,ES,M	Th	
	Vicia sp.	IT	Th	
	Vicia sativa L.	IT,ES,M	Th	
	Vicia variabilis Freyn & Sint.	IT.	Th	
		11	111	
Fagaceae	Querqus infectia Oliv.	IT	Ph	
Juglandaceae	Juglans regia L.	IT,ES,M	Ph	
Juncaceae	Juncus articulatus L.	Cosm	Cr	*
Lamiaceae	Prunella sp.	IT,ES,M	Ch	
	Salvia sp.	IT,ES,M	Ch	
	Salvia vividis L.	IT,ES,M	Ch	
	Ziziphora tenuior L.	IT	Th	
Liliaceae	Muscaria caucasicum Griseb	IT,M	Cr	
	Allium vavilovii M.Pop. & Vved.	IT	Cr	*
	Lilium sp.	ES	Cr	
Malvaceae	Alcea crassicaulis I.Riedl.	IT	Не	
	Alcea kurdica (Schlecht.) Aleff.	IT	Не	
	Malva neglecta Wallr.	IT,ES,M	Не	
Plantaginaceae	Plantago lanceolata L.	IT,M	Не	
Poaceae	Aegilops triuncialis L.	IT	Th	
	Avena sterilis L.	IT,M	Th	
	<i>Boissiera squarrosa</i> Hochst. Ex Steud	IT,M	Th	
	Bromus danthoniae Trinius	IT	Th	
	Bromus scoparius L.	IT,M	Th	
	Dactylis glomerata L.	IT,ES,M	Не	
	Festuca arundinaceae schreb.	IT	Не	
	Hordeum bulbosum L.	IT	Cr	
	Hordeum marinum Hudson	IT,ES,M	Th	
	Phalaris paradoxa L.	ES	Ch	
	Poa sp	IT	Не	
	Poa trivialis L.	IT,ES,M	Th	
	Secal montanum Guss.	IT,ES,M	Th	
	<i>Taeniatherum crinitum</i> (Schreb) Nevski.	M,SS,IT	Th	
	Cynodon dactylon (L.)Pers.	Cosm	Cr	

J. Bio. & Env. Sci. 2014

	Vulpia myuros (L.) C.C. J.F.Gmelin.	Cosm	Th	
Polygonaceae	Polygonum sp.	SS	Ph	
	Rumex acetosella L.	IT,ES	Cr	
	Rumex acetosa L.	Cosm	Не	
Ranuculaceae	Ranunculus repens L.	IT,M	Не	
	Delphinium sp.	IT,SS	Не	
Rosaceae	Sanguisorba minor Scop.	IT,ES,M	Не	
	Cerasus incana (pall.) Spach	IT	Ph	
	Fragaria vesca L.	IT,ES,M	Ph	
	<i>Rosa foetida</i> var. bicolor	IT	Ph	
	Amygdalus wendelboi <u>Freitag</u>	IT	Ph	
	Pyrus salicifolia pall.	IT	Ph	
	<i>Crataegus meyeri</i> A.pojark	IT	Ph	
	Crataegus pontica C.koch	IT	Ph	
	Cerasus mahaleb (L.) Miller	IT	Ph	
	Rubus japonicas L.	IT	Ph	
Rubiaceae	Galium aparine L.	IT,ES,M	Th	
Salicaceae	Salix acmophylla Boiss.	IT,ES,M	Ph	
	Populus nigra L.	IT,ES	Ph	
Simarubaceae	Ailanthus glandulos Desf.	IT	Ph	
Ulmaceae	Ulmus minor Miller	IT,ES,M	Ph	
	Zelkova carpinifolia (Pallas) C. Koch	IT,ES,M	Ph	
	Celtis caucasica Willd.	ES,M	Ph	
Vitaceae	Vitis sylverstris C.C.Gmelin	IT	Ph	

J. Bio. & Env. Sci. 2014

Discussion

Zagros Mountains are very important and one of the most representative and emblematic ecosystems and deserve a high priority for conservation. 90 families of total 150, 430 genus of total 1215, 1201 species of 7502 and 50 endemic species (17%) have been recorded from this area. This is because of the geographical isolation of this mountain system (Noroozi *et al.*, 2007).

Quercus infectia as an endemic species is the dominant tree while the vascular component of this plant community comprises 182 tree and shrub of total 500 tree and shrub species in Iran (36%) and since this forest has been reduced of its original expanse (more than 20% equal 1200000 ha), the size of remaining fragments may be an important predictor of plant species richness. The high percentage of endemism and rare species in this area and the delicate ecosystems are good reasons for particular attention to stop future loss of biodiversity in high mountain regions Also, during the Pleistocene only valley glaciation (Agakhanjanz and Breckle, 1995) took place in these mountains thus enabling many taxa to withstand and to develop a high degree of endemism, mainly on relict stands. These phenomena could be the most important reasons of the high level of endemism in Iran mountains. During middle Pleistocene, when mountains glaciation seemed to have been at a maximum (Agakhanjanz and Breckle, 1995), vegetation belts migrated down. Refugial stands and other isolated areas opened. In the postglacial movement of the flora to higher mountain areas was possible, by adaptation and by the changing temperature regime (Noroozi et al., 2007).

Zagros Mountains are richer than Alborz in endemic species (Noroozi *et al.*, 2008) and the endemicity 8.3% were recorded in the present study. Among these endemic species, phanerophytes accounted for 0.92%, chamaephytes, Therophytes and cryptophytes 1.85% each and hemicryptophytes 3.7%. Herbs did not have any endemics. This indicates that hemicryptophytes make substantial contribution to the levels of endemism in these forests.

When species richness is compared it can be seen that the ratios of herbaceous (cryptophytes, therophytes and hemicryptophtes) to woody (phanerophytes and camaephytes) species are quite variable (68% against 31.5%). There are many literature references from recent years that evidence increasing temperature could force plants to migrate upwards until they reach the highest elevations. Therefore many mountain ranges which host a large number of endemic plants are very likely to suffer critical species losses (Theurillat and Guisan, 2001; Pauli et al., 2003, 2007; Noroozi et al., 2007). According to climatic data from meteorological stations we can see increasing temperature in this area during the recent decades. From the data available it can be concluded that in this forest Poaceae, Asteraceae and Fabaceae were the most dominant families, which is typical for the forests of Iran (Fatahi et al., 2009; Ghahramani Nejad and Agheli, 2009; Ghahraman et al., 2006). Poaceae, the most abundant family in terms of species and individuals in our study and one of the richest families in flora of Iran, was well distributed, because the degradation of trees and less crowded overstorey that enabled higher radiation on the soil surface. Therophytes represent the most protection to the renewal tissues (Raunkiaer, 1934; Cain, 1950), the predominance of therophytes reflects an effective strategy for avoiding water losses due to humidity extremes and water deficiencies (Van Rooyen et al., 1990) and their importance increases with decreases of rainfall (Raunkiaer, 1934). Low rainfall levels, high temperature, drought and short growing season are the most important factors in the dominant of therophytes (Raunkiaer, 1934; Cain, 1950). Other factors in introduction and spread of weedy grasses (therophytes) are the destruction factors (overgrazing, cutting trees for fuel and agriculture) and road construction in the region which resulted reducing the diversity of this area most notably Fagaceae. These disturbances may also significantly lower plant species richness and destroy understory plant diversity and paved the way to alien plant invasion. Compaction by cattle reduces the volume and continuity of larger pores in the soil, thus diminishing the movement of water and air through the soil profile (Maass 1995). This process reduce the

ability of certain seeds germinate and damages trees

J. Bio. & Env. Sci. 2014

and shrubs with shallow root systems (Gillepsi *et al.*, 2000).

Approximately 14.5% of the flora consists of chamaephytes, most of them are thorny cushions. In spite of low frequency, cover of these forms is high in most of the habitats. The cushion growth form occurs in various types. This formation is adapted to the intensive radiation, to dry and windswept sites (Ku[°]rschner, 1986). Additionally they are rather resistant to grazing. The dominance of thorn-cushion formations is obviously one of the consequences of long-term overgrazing and land use. The severe overgrazing in most parts of high altitudes in recent years resulted in a spread of poisonous species as e.g. Euphorbia as have been seen in Alborz, Binalud and Sahand Mountains as well (Noroozi *et al.*, 2007).

According to Archibold (1995) the frequency of hemicryptophyte is the results of cold climate and altitude. They reserve water, losing their leaves or reduce the size if the leaves and reduction the vegetative growth. The hemicryptophytes fall into three subgroups:

Rosettes and small stemmed plant forms mostly occur in highest altitudes

- Graminoids which comprises species belonging to Poaceae and Cyperaceae and Juncaceae.

-Tall herbs and Umbellifereae-like herbs: They are tall herbaceous plants belonging to Apiaceae, Polygonaceae.

The geographical distribution of plants reflects the climate condition (Mobayen, 1991). Considering this fact that most species of this region are Irano-Turanianan elements, we can conclude that this region belongs to Irano-Turanianan growth zone. Noroozi *et al.*, (2007) showed the same results. But, plant physiognomi types of this region showed that Euro-Siberian and Mediteranean had more than 28% of species, it revealed there is a close relation and the determination of boundary between Euro-Siberian and Mediteranean growth zone and Irano-Turanianan was difficult (Zohary, 1973). It is concluded that that study area is defined to the Irano-

Turanianan growth zone that growth elements of Euro-Siberian and Mediteranean have got into. Also according to results of this study, it can be concluded that the research area is located in Ecoton region, however, Majnonian (2004) believed this area is located in Euro-Siberian region, Pontiac sub region, Euxino-hyrcanian province and Hyrcanian sub province.

Results from this study shared a number of similarities compared to northern forest of Iran. But it has been noted that northern forest contain high levels of species richness (Naginejad and Zarezadeh, 2012; Ramezani *et al.*, 2008; Abdi *et al.*, 2009; Akhani, *et al.*, 2010; Ghahreman *et al.*, 2006; Jafari, and Akhani, 2008; Ramezani *et al.*, 2008; Mousavi *et al.*, 2012) while species as *Quercus infectia*, *Pistacia atlantica* and *Amygdalus* spp were mainly found in western forest.

Conclusion

Floristic studies have important consequences for forest management and conservation. Apart from ecological reasons, maintaining biodiversity in forest ecosystems has economic, spiritual, ethical, scientific and educational importance. This study helps to complete the description of biodiversity and may be used to interpret aspects of mountain forests. Much more research is needed to provide directly relevant and applicable evidence for a better understanding of the Western forest, including factors affecting the trees special Querqus infecta as the dominant species which has been reduced increasingly due to agriculture, mining, cutting trees, road and construction of hydro-electric projects. Therefore, the preservation of these forests is crucial not only for conservation of its rich biodiversity, but also for meeting the basic needs of the local population. Most of the endemic species with a narrow distribution in which are potentially endangered and vulnerable species, are severely threatened. Therefore, the protection and management of rangelands in this zone needs to be considered.

Acknowledgement

We are thankful to Mr. Ahmad and Edris Amousi with their assistance in the field.

References

Abdi E, Majnouunian B, Rahimi H and Zobeiri M. 2009. Distribution and tensile strength of Hornbean (*Carpinus betulus*) roots growing on slopes of Caspian forest, Iran. Journal of Forestry Research **20(2)**, 105-110.

Agakhanjanz O, Breckle SW. 1995. Origin and evolution of the mountain flora in middle and central Asia. In: Chapin III FS, Ko"rner C (eds) Arctic and alpine biodiversity: patterns, causes and ecosystem consequences. Ecology Studies **113**, 63-80.

Agakhanjanz O, Breckle SW. 2002. Plant biodiversity and endemism in high mountains of Central Asia, the Caucasus and Siberia. Mountain biodiversity – a global assessment. Parthenon Publ. Chapter **9**, 117-127.

Agakhanjanz, O, Breckle SW. 1995. Arctic and alpine biodiversity: Origin and evolution of mountain flora in Middle Asia and neighboring mountain regions

Akhani H, Djamali M, Ghorbanalizadeh A and Ramezani E. 2010. Plant biodiversity of Hyrcanian relict forests, N Iran: an overview of the flora, vegetation, palaeoecology and conservation. Pakistan Journal of Botany **42**, 231-258.

Akhani H. 1998. Plant biodiversity of Golestan National Park. Stapfia **53**,1-411.

Akhani H. 2005. The illustrated flora of Golestan National Park, Iran, Tehran Univ. Press., Vol. p.1-4811, 481pp. (In Persian).

Archibold OW. 1995. Ecology of world vegetation. Chapman and Hall Inc. London, 510. Arzani H, Basiri M, Khatibi F, Ghorbani G. 2006. Nutritive value of some Zagros Mountain rangeland species. Small Ruminant Research **65**, 128-135.

Asri U. 2000. An ecological survey of plant communities of arid regions-Case study: Touran Biosphere Reserve, Semnan Province, Iran. PhD. Thesis, R&S unit of Islamic Azad Univ., 302. (In Persian).

Assadi M, Maassoumi AA, Khatamsaz M, Mozaffarian V. 1988. Flora of Iran. Vols. 1-66, Research Institute of Forests and Rangelands Publications, Tehran. (In Persian).

Bradshaw CJA., Sodhi NS and Brook BW. 2008. Tropical turmoil: a biodiversity tragedy in progress. Frontiers in Ecology and the Environment 7, 79-87.

Cain SA. 1950. Life-forms and phytoclimate. The Botanical Review 16(1), 1-32.

Ebrahimi RM, Latifi G, Bodaghy E. 2003. The role of Pistacia atlantica in forest management of outside Caspian area of Iran. Iranian Journal of Forest and Poplar Research, a Special Issue: The Second National Symposium on Wild Pistachio. **333**, 518-542 (Iin Persian).

Eeley K, Avies S, Erez O, Hubbell S, Oster R. 2011. Directional changes in the species composition of a tropical forest. Ecology **92(4)**, 871-882.

El-Moslimany AP. 1986. Ecology and latequaternary history of the Kurdo-Zagrosian oak forest near Lake Zeribar, Western Iran. Vegetation **68**, 55-63.

Fatahi B, Aghabaygi A, Ildormi S, Sabetpor A, Erfanzadeh T, Ahmadipor S. 2009. Studies on life-forms and geographical region of north of Iran (Study Case: Noor). Geography and Management 14(27). **Ghahramani Nejad F and Agheli S**. 2009. Floristic composition of Kiasar National Park. Taxonomy and Biosystematics 1, 47-62.

Ghahreman A, Naqinezhad A, Hamzeh'ee B, Attar F and Assadi M. 2006. The flora of threatened black alder forests in the Caspian lowlands, Northern Iran. Rostaniha 7, 5-30.

Ghazanfari H, Namiranian M Sobhani H, Mohajer RM. 2004. Traditional forest management and its application to encourage public participation for sustainable forest management in the northern Zagros Mountains of Kurdistan Province, Iran. Scandinavian . Journal. Forest. Research. **19(4)**, 65-71.

Gillespie TW, Grijalva A, Farris CN. 2000. Diversity, composition and structure of tropical dry forests in Central America Plant Ecology **147**: 37-47.

Hopper SD & Gioia P. 2004. The Southwest Australian Floristic Region: evolution and conservation of a global diversity hotspot. Annual Review of Ecology, Evolution, and Systematics, **35**, 623-650.

IPCC, 2007a. Climate Change 2007: Impacts, Adaptation and Vulnerability. Working Group II contribution to the Fourth Assessment Report of the Intergovernmental Panel on Climate Change. In: Parry M, Canziani O, Palutikof J, van der Linden P, Hanson C, (ed.s) Cambridge University Press Cambridge, UK and New York, NY, USA

Jafari SM and Akhani H. 2008. Plants of Jahan nama protected area, Golestan province, N. Iran. Pakistan Journal of Botany **40**, 1533-1554.

Körner C. 2002. Mountain biodiversity, its causes and functions: an overview. In: Körner C, Spehn EM,. (ed.s) Mountain biodiversity: a global assessment. Parthenon Publishing, London. **Ku¨rschner H**. 1986. The subalpine thorn-cushion formation of western South-West Asia: ecology, structure and zonation. Procprocessing Royal Society Edinburg **89B**, 169-179.

Ludwig JA, Reynold JF. 1988. Statistical ecology: a primer on methods and computing. New York: John Wiley & Sons.

Maass J. 1995. Conversion of tropical dry forest to pasture and agriculture. In: Bullock SH, Mooney HA, and Medina E, (ed.) Seasonally dry tropical forests. Cambridge Univ. Press, Cambridge, 399-422.

Majnoonian H. 2002 Guidance to National Park and Preserved Areas Preparation for Tourism, International Uunion of Preservation. (In Persian).

Mobayen S. 1991. Phytogeographical. Tehran: Tehran University Press, 271.

Mousavi KS, Ali Roshani G, Jalali SG and Shahrdami A. 2012. The effects of cover crown, percentage and slope aspect on the Quantitative Distribution of the Alder's Saplings in Forests of North of Iran. Resources and Environment **2(1)**, 17-20.

Naginejad A, Zarezadeh S. 2012. Study on plant sociology of Noor and Sisangan forests, mazandaran Province. Botany, **5(16)**, 103-121.

Noroozi J, Akhani H, Breckle S. 2008. Biodiversity and phytogeography of the alpine flora of Iran. Biodiversity Conservation **17**:493-521

Noroozi J, Akhani H, Breckle SW. 2007. Biodiversity and phytogeography of the alpine flora of Iran. Biodiversity Conservation DOI 10.1007/s10531-007-9246-7.

Pauli H, Gottfried M, Dirnbock T. 2003. Assessing the long-term dynamics of endemic plants at summit habitats. In: Nagy L, Grabherr G, Ko[°]rner C *et al.* (eds.). Alpine biodiversity in Europe – a Europewide assessment of biological richness and change. Ecological Studies, vol 167. Springer, p. 195-207.

Pauli H., Gottfried M, Reiter K, Klettner C, Grabherr G. 2007. Signals of range expansion and contractions of vascular plants in the high Alps: observations (1994–2004) at the GLORIA master site Schrankogel, Tyrol, Austria. Global Change Biology **12**, 1-10.

Peres C A, Gardner TA, Barlow J, Zuanon J, Michalski F, Lees AC, Vieira ICG, Moreira FMS and Feeley KJ. 2010. Biodiversity conservation in human modified Amazonian forest landscapes. Biological Conservation 143, 2314-2327.

Pickering C, Hill W, Green K. 2008. Vascular plant diversity and climate change in the alpine. Biodiversity Conservation **17**, 1627-1644.

Pourreza M, Hosseini SM, Zohrevandi AA, 2012. Spatial variations of diameter of *Pistacia atlantica* (Desf.) trees in Zagros area (Case Study: Pirkashan, Kermanshah). Journal of Wood & Forest Science and Technology, **19(3)**, 1-19.

Pourreza M, Shawb JD, Zangeneh H. 2008. Sustainability of wild pistachio (Pistacia atlantica Desf.) in Zagros forests, Iran. Forest Ecology and Management **255**, 3667-3671.

Ramezani E, Mohadjer MR, Knapp HD, Ahmadi H and Joosten H. 2008. The late-Holocene vegetation history of the Central Caspian (Hyrcanian) forests of northern Iran. The Holocene **18**, 307-321.

Raunkiaer C. 1934. The life forms of plants and statistical geographical. Oxford: Clarendon Press, 632.

Scholes RJ, Biggs R. 2004. Ecosystem services in southern African: a regional assessment. Council for Scientific and Industrial Research, Pretoria

Stephens S, Wagner M. 2007. Forest plantations and biodiversity: A fresh perspective. Journal of Forest **105**, 307-313.

Swaine M, Liebsch D. 2011. Diversity distribution and floristic differentiation of the coastal lowland vegetation: implications for the conservation of the Brazilian Atlantic Forest Marcia C. M. Marques. Biodiversity and Conservation **20**, 153-168.

Theurillat JP, Guisan A. 2001. Potential impacts of climate change on vegetation in the European Alps: a review. Climatic Change. **50**, 77-109.

Van Rooyen MW, Theron GK, Grobbelaar N. 1990. Life forms and spectra of flora of Namaqualand, South Africa. Journal of Arid Environments **19 (2)**, 133-145.

Wright SJ. 2005. Tropical forests in a changing environment. Trends in Ecology and Evolution **20**, 553-560.

Zohary M. 1973. Geobotanical foundations of the Middle East. Gustav Fischer Verlag, Stuttgart.